

NOTE: This map is not intended for use as a trail map. If you plan on hiking any of the longer trails, and if you are not familiar with the area. we suggest using trail maps showing topography. Maps can be obtained from the locations listed on the back

The Sheltowee Trace National Recreation Trail (Trail #100) traverses the entire length of the Daniel Boone National Forest. Part of the Sheltowee Trace passes through the Red River Gorge. The trail is marked by a diamond-shaped blaze or a turtle

> The clifflines of the Red River Gorge are beautiful, but they are also dangerous. Please be careful.

A pass is required for parking overnight in the Gorge and Indian Creek Area (between

the hours of 10 p.m. and 6 a.m.). available in local stores and at the District Office in



1. Camping is PROHIBITED within 100 feet

These sensitive areas provide critical habitats for plants and animals.

trip for you and other forest users.

Do not camp in rockshelters.

300 FEET

- In any picnic or parking area.
- Within 300 feet of any developed trail.

close to you at all times. Don't let them run.

Trees and bushes can't be trusted to hold

travel after dark, stay in familiar areas and

Foot travel after dark is not safe. If you must

Plan to arrive at your destination before dark.

Avoid camping near the edge of cliffs. You

.m.q 0E:d of .m.e 00:e mort llef dguordf

Center is open seven days a week during spring.

and souvenirs are available for purchase. The

and other information. Maps, passes, books

the area. The Center provides trail, camping

unique resources and spectacular geology of

gninneal letnamnorivna-lerutluð aibelð

in the Gorge that dates back to the late 1800's.

reconstructed log house, is the only structure

Gladie Historic Site. The Gladie Cabin, a

other agencies are working to protect these

the Gorge their home. The Forest Service and

and rare species of plants and animals make

A number of endangered, threatened, sensitive,

history contribute to the diversity of the area.

Geographic location, topography, and glacial

Plants and Animals. The Gorge supports

REGULATIONS

Observe these simple rules to help us protect

the forest and ensure a safe and pleasurable

.efil lemine bne fneld fo verse leuzunu ne

species and their habitat.

Center. Learn about the cultural heritage,

may be closer to the edge than you realize.

killed by a fall from a cliff.

year, visitors are injured or

are also dangerous. Every

Gorge are beautiful, but they

The clifflines of the Red River

SAFETY

CLIFFLINE

Alcohol and cliffs don't mix! If you drink,

Watch your footing when walking near cliffs.

Watch your children carefully, and keep them

.díle uov fi uov

.jdgildzelt e seu

Cliffs

Dangerous

WARNING

avoid getting close to cliffs.

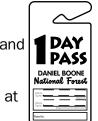
- Within 300 feet of any road.

- **Camping is NOT permitted:**

 - of the base of any cliff, or the back of any rockshelter.
 - 2. YOU ARE PROHIBITED from building, maintaining, attending, or using a fire, campfire, or stove fire within 100 feet of the base of any cliff, or the back of any rockshelter.



- Rock climbing is permitted. However, new route development must be approved by the Forest Service. Climbing and rappelling are NOT PERMITTED within 300 feet of Sky Bridge, Gray's Arch, Nada Tunnel, and Chimney Rock Overlook, and other areas as posted.
- Keep vehicles on established roads. All vehicle traffic is restricted to roads in the Geological Area.
- Parking on Tunnel Ridge Road is limited to designated parking sites only.
- You must purchase a pass for parking overnight in the Gorge and Indian Creek area (between 10 p.m. and 6 a.m.). Passes are available from local stores and at the District Office in Stanton.



859-745-3100 Visit our website at:

Winchester, KY 40391

Supervisor's Office

1700 Bypass Road

http://www.southernregion.fs.fed.us/boone/

District Office.

vandalism to the Stanton

resources are protected

All artifacts and cultural

encourage others to

Obey all signs and

soil, dig, or move

Do not disturb the

law. Report looting or

by state and federal

o the same.

rocks.

Do not collect or dig for artifacts.

destroyed they are gone forever. To preserve

with whom we have shared this land. Once

common inheritance from past generations

These tragile archaeological resources are

settlement by colonial Europeans moving west. Thomas Walker, and Daniel Boone preceded

and adventurers such as Christopher Gist, Dr.

was occupied by the Shawnee and other tribes,

Gorge provide many clues about how they lived.

archaeological sites scattered throughout the

people who lived in the Gorge. These Native

providing insight into the lives of prehistoric

Archaeology. Archaeological studies are

and Scenic River, the Red River, offers the

The Red River. Kentucky's first National Wild

in full operation from mid-April through the

available during the off season. Koomer Ridge

remain open year round, although no water is

on a first-come, first-served basis. Tent sites

tables, and an amphitheater. Sites are available

Area with trailer/tent spaces, vault toilets, fire

Koomer Ridge Campground is a U.S. Fee

INFORMATION

Gladie Cultural-Environmental Learning Center

You may request information about trail

conditions, trail maps, and recreation

opportunity guides from:

Stanton Ranger District

705 W. College Avenue

3451 State Route 715 Frenchburg, KY 40322

Stanton, KY 40380 606-663-2852

606-663-8100

grills, lantern posts, drinking water, picnic

In later times, history records that the area

e - sevil reines of earlier lives - a

Do not disturb rock shelters.

farmsteads still tell their stories.

Campsites, old buildings, and historic

Americans left no written records, but

canoeist a memorable trip.

end of October.

or along the cliffs.

erstishers in rockshelters

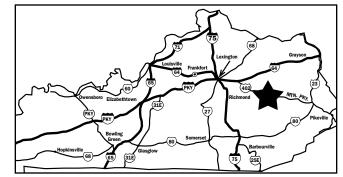
Don't camp or build

estie lisigeological archaeological esties and habitat for threatened and endangered species


these sites:

Directions: From Interstate 64, take exit 98 to the Bert T. Combs Mountain Parkway. From the parkway, take exit 33 (Slade) and turn left onto KY 11. To access Gladie through Nada Tunnel, turn left onto KY 15, travel 1.5 miles west and turn right onto KY 77. Then follow 77 to KY 715 and turn right. Stay on 715 and follow the signs to Gladie.

NOTE: Visitors are required to purchase a pass for parking overnight in the Gorge and Indian Creek area (between 10 p.m. and 6 a.m.). Passes are available from local stores and at the District Office in Stanton.



R8-RG 240 Revised July 2004 USDA is an equal opportunity provider and employer.



logging railroad during the early 1900's.

trails in the Red River Gorge. Horses are

and all motorized vehicles are prohibited on

trails are open to hiking only. Mountain bikes

designated National Recreation Trails. These

accessible arches is Sky Bridge, 75 feet long

be found or viewed from the 60 miles of hiking

Hiking Trails. Many arches in the Gorge can

forested slopes and narrow stream valleys.

shelters, and towering cliffs encircling steep,

This 12,646-acre area features arches, rock

Wilderness, a rugged and undeveloped area

backdrop for more than 100 natural arches.

spectacular views of heavily forested slopes,

OV vd bejdluce. Sculpted by 70

million years of wind and water, the Gorge offers

and variety of natural stone arches in the Gorge

,9sie, Stone Arches. The number, size,

Passes are available from local stores and at

for parking overnight in the Gorge and Indian

Note: Visitors are required to purchase a pass

wildlife, spectacular geological features, primitive

Forest. It is managed for year-round public use

the Gorge is a part of the Daniel Boone National

Forest Service. A National Natural Landmark,

area designated and managed by the USDA

Geological Area, a unique and scenic natural

MELCOME to the Red River Gorge

Daniel Boone

National Forest

Red River

Gorge

Stanton Ranger District

and enjoyment and to protect its watershed,

Creek area (between 10 p.m. and 6 a.m.).

the District Office in Stanton.

character, and public safety.

ridges, and cliffs that provide a stunning

.2861 ni zesngno. Vd zesnnebliw ze betengizeb.

Clifty Wilderness. Within the Gorge is Clifty

trails. One of the best known and most

Trails within the Red River Gorge have been

permitted on designated trails.

and 23 feet high.

to one-lane traffic only, was built for use by a

Tunnel, located along KY 77. This tunnel, open

Red River Gorge is through the 900-foot Nada

Nada Tunnel. An interesting way to enter the

United States Department of Agriculture